
# Citizens for an Accountable Mega-Hospital Planning Process (CAMPP)



## The proposed site of the new hospital is physically detached from the communities it should serve

- Its location beyond all residential neighbourhoods at the far end of the airport land means there is no direct way to access it from the core
- This major community institution will no longer anchor Windsor's urban core
- As long as the airport remains where it is, Windsor residents' access to acute healthcare services will be dislocated from the city
- The zoning of the location is tied to a proposed 400 hectare / 1,000 acre development south of the airport.

Note: The distance projections in the hospital proposal don't specify whether they are as the crow flies, or exact routes. Many W-E residents who technically live within 10km of the County Rd 42 location will find themselves travelling significantly further to get around the airport land.

All of CAMPP's distance projections are exact, and we have selected the shortest routes available in our calculations.



CAMPP'S CONCERNS: ACUTE



CCESS to hospital healthcare services



OST of infrastructure for greenfield construction



**RBAN PLANNING** 



RANSPARENCY lacking in site selection process



NVIRONMENT - farmland protection and amount of driving

# A Groundswell of Opposition to a Flawed Proposal

<u>Link to Interactive Map</u> showing first edition ReThink signs throughout Windsor and Essex County. Click on map below to see current edition of signs:





# **Principles for a Good Plan**

To guarantee affordable, timely healthcare services in Windsor-Essex, a good plan must start by understanding the needs of a rapidly aging community with stagnant future population growth, that is spread out over a large geographic area.

### 1. Access to the right healthcare:

- Maximise ease of access for the greatest number of people, regardless of income or age
- Address root causes of bed shortages and bottlenecks, including: ER and surgical wait times, and bed shortages for residents waiting for LTC and ALC.

### 2. Community Stewardship

- Maintain a focus on social and environmental responsibility
- Use public funds responsibly from start to finish

### 3. Sustainable development

- Follow the language and principles of Ontario Planning Policy that prioritizes the removal of barriers to access for persons with disabilities and seniors, cost-effective development, active transportation, sustainable land use and adaptive reuse
- Plan according to population density and demographic trends
- Build in established neighbourhoods
- Ensure efficient land use with a compact building design

# What CAMPP means by "ReThink"

CAMPP's goal is very specific. We are asking for one thing only: a transparent, unbiased and thorough hospital system planning process.

# 1. Acknowledgement that what has been proposed is not good enough

- While Ottawa and Muskoka face different issues with regard to their proposed new hospital, they have reconsidered in the face of public concern. We are asking the same for our region.
- It is inexcusable that our elected officials (councillors and MPPs) claim to have no say in the matter of the hospital planning process and its location.
- It is unacceptable that they stand by in the face of clearly identified problems that threaten residents' access to healthcare services and the health and well-being of our community.

## 2. We need an independent third party to step in

- In other communities, the re-start began with a promise to conduct independent public consultations.
   We too would like to see a series of well-publicized, readily accessible town hall meetings.
- 3. Information should be freely given, questions comprehensively answered and respectful discussion encouraged
  - With input and involvement from experts in their fields, such as: frontline healthcare workers, urban planners, architects, environmentalists, infrastructure specialists, community organizers, as well as the general public, these open door meetings will provide the basis for the best possible solution regarding the future of our healthcare in Windsor-Essex.

Only then can we be assured of a regional healthcare solution that's accessible, cost-effective, and in alignment with both planning and environmental policy.

# Windsor population expectations have been falling since 2008 Source of High, Low & Reference Scenarios: Windsor Planning Department February 2018

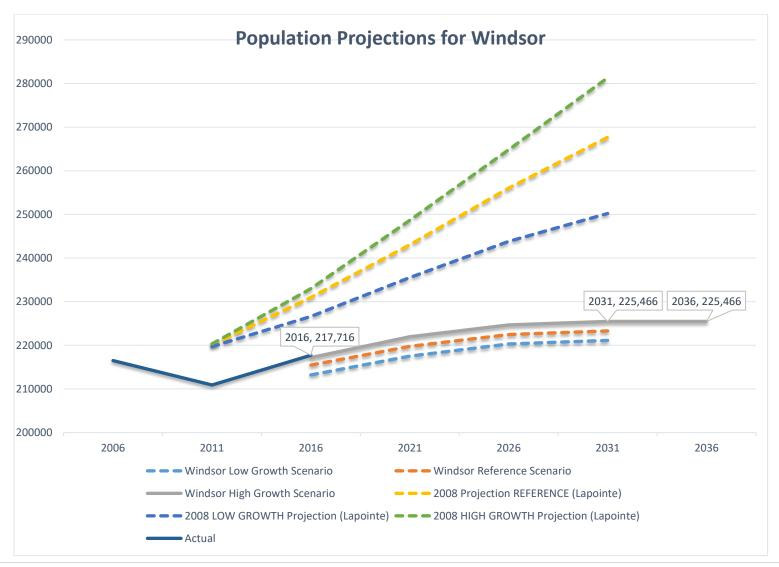


Table 1: Windsor Potential Growth Scenario

| Year                            | 2016    | 2021    | 2026    | 2031    | 2036    |
|---------------------------------|---------|---------|---------|---------|---------|
| 2015 Projection (Planning Dept) | 217,716 | 221,955 | 224,677 | 225,466 | 225,466 |
| Growth                          |         | 4,240   | 2,722   | 789     | NIL     |
| (5 year increments)             |         | 4,240   | 2,/ 22  | 709     | IVIL    |

The overall population of the City is anticipated to grow by approximately 7,750 persons between 2016 and 2036. It is possible as a result of an aging demographic that the population of the City may decline slightly between 2031 and 2036. For the purposes of this analysis we have assumed no growth in the 2031 – 2036 period. It is noted that reduced population does not mean reduced housing units since reduction in family size increases demand for housing.

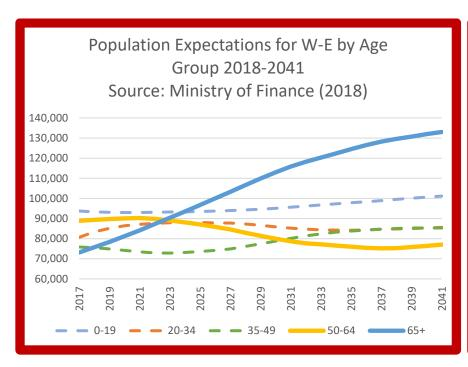
January 2018 MHBC | 56

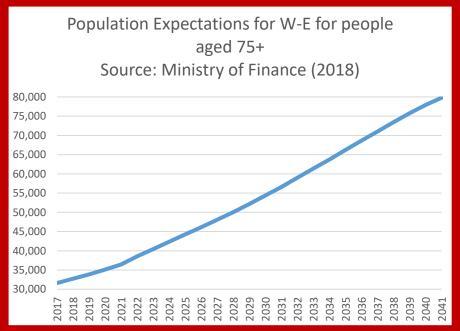


# Essex County Long-Term Population Projections Source: Ministry of Finance (Updated 2018)

Essex County's overall population is expected to grow by 70k or 17% between now and 2041.

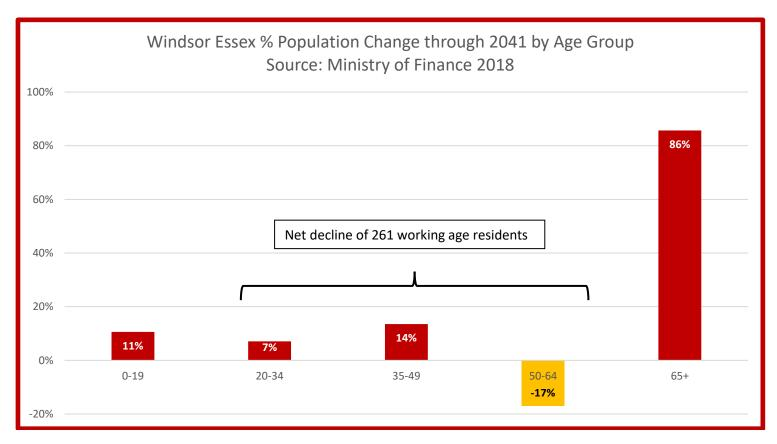
86% of this growth will come from the cohort of residents older than 65. 69% of our population growth will be made up of those who are older than 75.





New subdivisions and health care located far from where our future seniors live will not serve them well if they wish to age in place. The latest Ministry of Finance projections show a rapidly aging community, while all the other age groups are expected to stagnate.

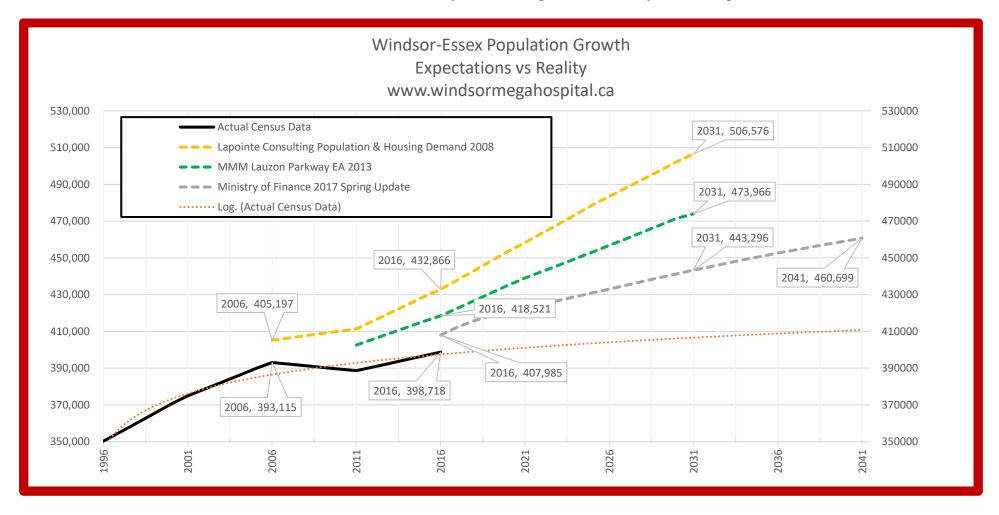
The decline in the 50-64 year old age group is troubling because it's the age at which people often are at their peak earnings potential.

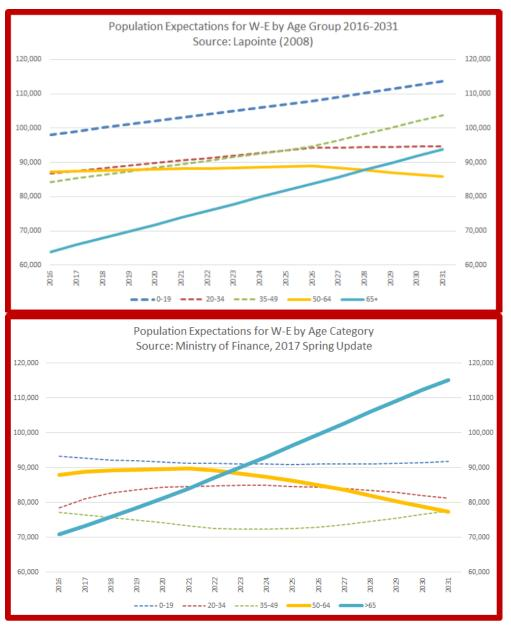


# 2016 Census and 25 Year Projection

The most recent census figures show a recovery to slightly above 2006 levels. These are short of projections.

Census data shows a need to update the figures in the reports being used.



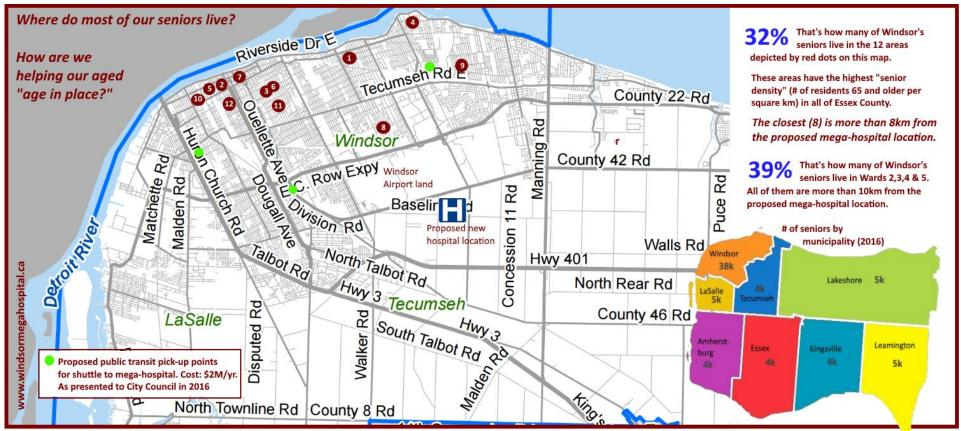


Official projections are based on outdated figures and are completely at odds with Ministry of Finance projections.

Population projections prepared in 2008 by the consultant Lapointe are at odds with the more recent Ministry of Finance figures. They predict steady increases in all age groups, except the 50-64 year old group, which only shows a very slight decline. In this model, children are the dominant group and seniors are a much smaller percentage of the total population.

The discrepancies between these two projections are worrisome. This is because the Lapointe projection, though out of date, is still being used by the City of Windsor to predict future employment growth in Windsor Essex.

An expectation of growth is the justification for developing Sandwich South.



The proposed greenfield mega-hospital location contravenes Planning Policy and Windsor's Official Plan. It increases land use barriers for seniors. It forces more driving and reduces the compactness of our urban form.

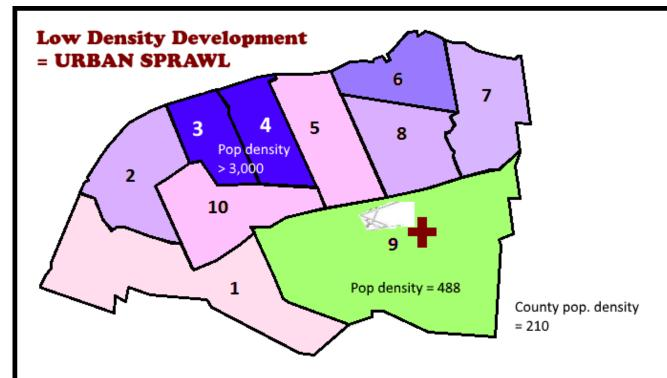
#### **Ontario Planning Policy**

1.1.1 Healthy, liveable and safe communities are sustained by improving accessibility for persons with disabilities and older persons by identifying, preventing and removing land use barriers which restrict their full participation in society.

#### Windsor Official Plan

- 4.2.2.3 encourage community planning, design and development that is sustainable.
- 4.2.2.4 promote development that meets human needs and is compatible with the natural environment.

| Geo<br>graphic |    |                         |      |       | # of seniors | 17.7%    |
|----------------|----|-------------------------|------|-------|--------------|----------|
| name           |    | Central point           | Ward | 65+   | /km          | % of pop |
| 5590040        | 1  | Rossini & Wyandotte     | 5    | 2,050 | 1,708        | 40%      |
| 5590032        | 2  | Park & Church           | 3    | 955   | 1,151        | 20%      |
| 5590033        | 3  | Mercer & Broadhead      | 3    | 965   | 985          | 20%      |
| 5590043.01     | 4  | Wyandotte & Westcheste  | 6    | 1,410 | 959          | 28%      |
| 5590031        | 5  | University & Oak        | 3    | 410   | 953          | 27%      |
| 5590034        | 6  | Langlois & Niagara      | 4    | 590   | 728          | 14%      |
| 5590035        | 7  | Glengarry & University  | 3    | 725   | 718          | 20%      |
| 5590018.03     | 8  | Westminster & Joinville | 8    | 1,005 | 679          | 29%      |
| 5590019.03     | 9  | McHugh & Magnolia       | 7    | 2,445 | 586          | 24%      |
| 5590030        | 10 | Martindale & McEwan     | 2    | 500   | 575          | 15%      |
| 5590024        | 11 | Shepherd & Langlois     | 4    | 580   | 552          | 15%      |
| 5590026        | 12 | Pine & Church           | 3    | 500   | 505          | 13%      |



| • | The 2 neighbourhoods closest to Windsor's city centre     |
|---|---|
|   | both have 15 times the population density of Essex County |

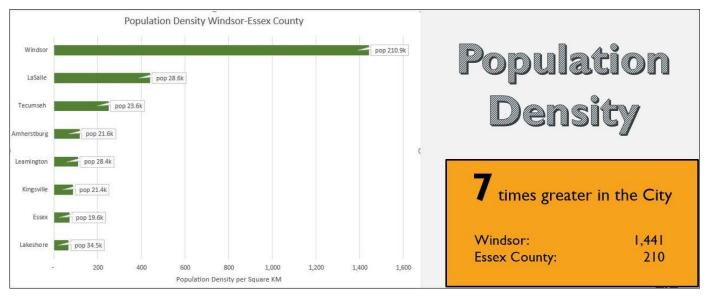
- The proposed hospital location is in an area that has Windsor's lowest population density
- With more than 3,000 members of staff travelling to and from the hospital every day, this will take Windsor's 2<sup>nd</sup> largest employer out of the city, greatly affecting traffic on our roadways, and vibrancy of the neighbourhoods left behind
- For residents without cars and those with mobility challenges, the distance to hospital will make it difficult for them to access hospital-based healthcare services

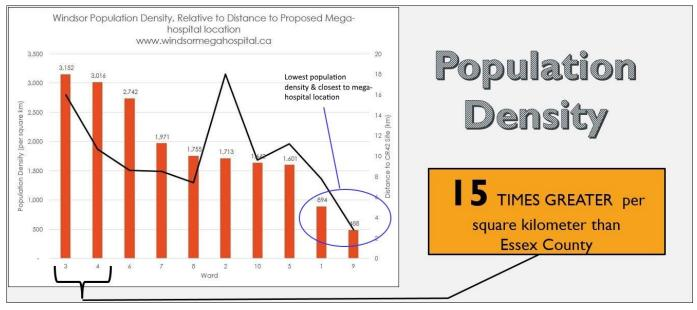
| Legend   |      |  |            |          |  |  |
|----------|------|--|------------|----------|--|--|
| Ward     |      | Populat<br>densi<br>(Reside<br>per Sq. | ty<br>ents | Pop 2011 |  |  |
|          | 3    | 3,                                     | 152        | 21,432   |  |  |
|          | 4    | 3,                                     | 016        | 24,126   |  |  |
|          | 6    | 2,                                     | 742        | 23,305   |  |  |
|          | 7    | 1,                                     | 971        | 23,058   |  |  |
|          | 8    | 1,                                     | 755        | 18,780   |  |  |
|          | 2    | 1,                                     | 713        | 20,042   |  |  |
|          | 10   | 1,642                                  |            | 19,698   |  |  |
|          | 5    | 1,601                                  |            | 18,407   |  |  |
|          | 1    |  | 894        | 22,071   |  |  |
|          | 9    |  | 488        | 19,945   |  |  |
| LaSalle  |      |  | 439        | 28,643   |  |  |
| Tecumsel | า    |  | 249        | 23,610   |  |  |
| Amherstb | ourg |  | 116        | 21,556   |  |  |
| Essex    |      | 71                                     |            | 19,600   |  |  |
| Lakeshor | е    |  | 65         | 34,546   |  |  |
| Windsor  |      | 1,                                     | 441        |          |  |  |
| County   |      |  | 210        |          |  |  |



Site of proposed mega-hospital, 13-16km from Windsor city centre, south of the airport Windsor's population density is 7 times that of the County

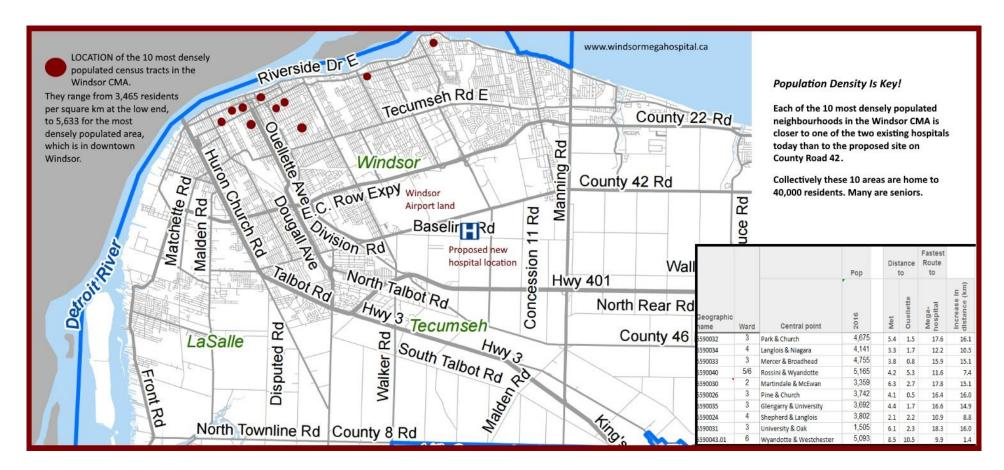
www.windsormegahospital.ca





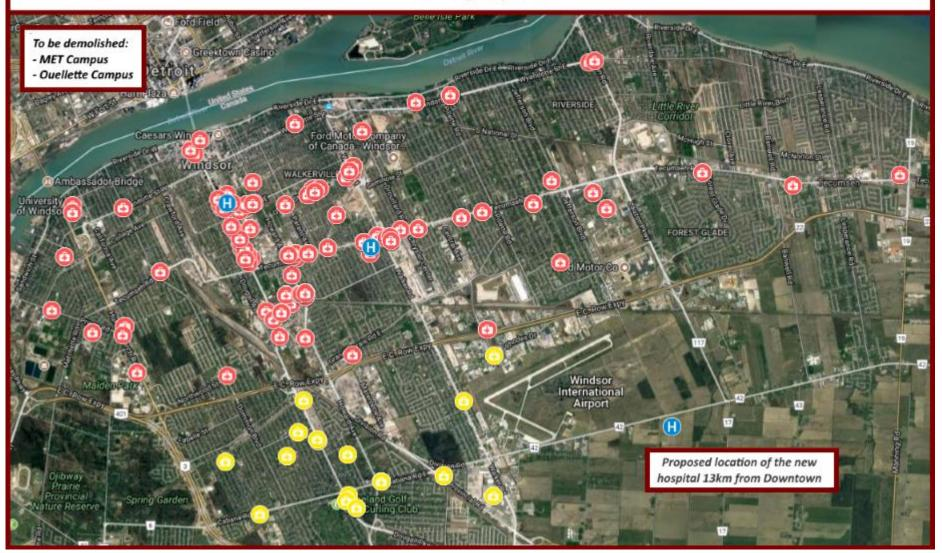
The 2016 Census provides insight into the **most densely populated census tracts within the Windsor CMA**. This map shows where the top 10 are located. These areas typically have numerous high rises. Many are retirement facilities, or independent living for retirees.

- Eight of these census tracts are clustered around the downtown area
- **All ten** are further from the proposed new hospital location than the closer of the existing facilities, nine of them considerably so as shown in the insert box in the bottom right of this map.



# 92% of Windsor physicians' offices are located north of EC Row today.

What will happen to them if the new hospital is built on County Road 42 at Concession 9? www.windsormegahospital.ca



# Aggregate distance travelled to hospital will increase if the proposed hospital location is approved.

Increased travel distance is more expensive, limits opportunities for active transportation, and creates barriers to healthcare, especially for those who don't drive, including seniors and those with disabilities.

62% of residents live **closer than 10 km** to a hospital today; only 45% live within 10 km of the proposed site<sup>1</sup>.

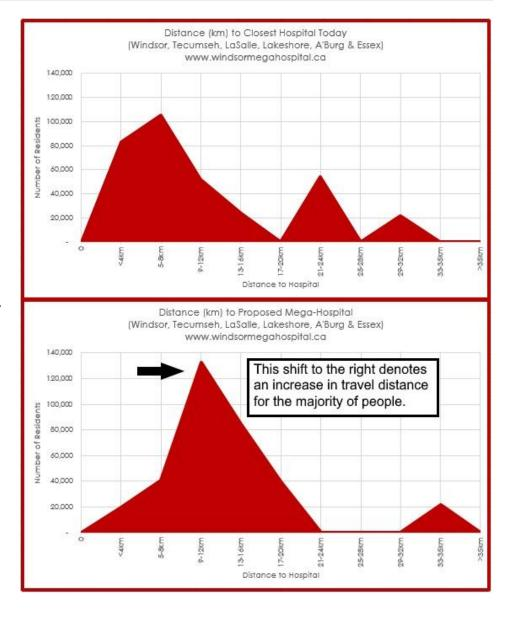
38% of residents live **farther than 10 km** from hospital today; 56% are more than 10 km from the proposed site.

30% of residents live **closer than 5 km** today. Only 6% live within 5 km of the proposed site.

Lakeshore and Essex residents live closer to the proposed hospital location than currently, while LaSalle and Amherstburg residents will be farther away.

Only one Windsor ward (the 20k residents in Ward 9) faces reduced travel distance.

Why does this proposal not include any satellite facilities to bring healthcare services closer to county residents?



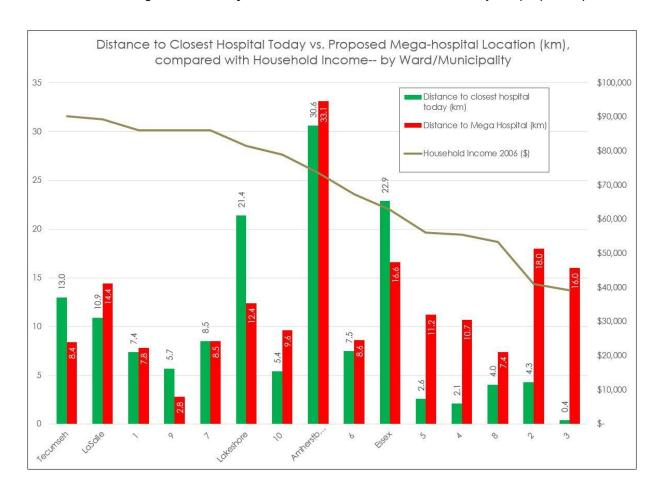
<sup>&</sup>lt;sup>1</sup> We excluded the approx. 50k Kingsville and Leamington residents from this analysis, because they will continue to be able to use the hospital in Leamington. While it is a community hospital, it does have an ER, ambulatory care and OR.



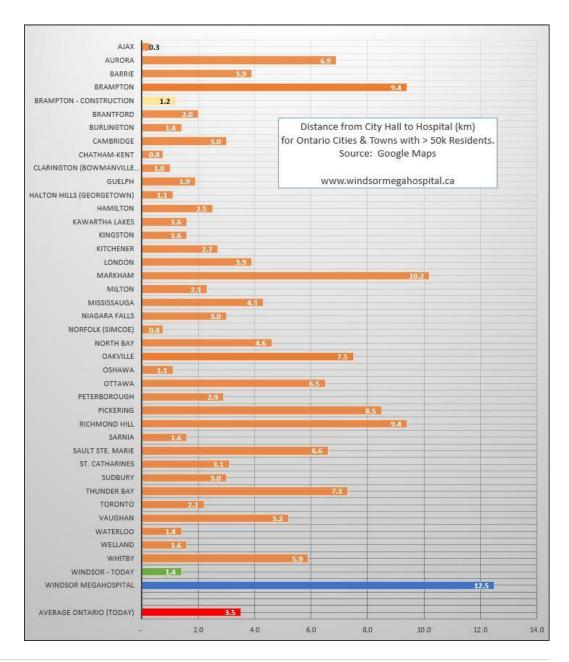
The proposed location, while being closer to the County, will not bring healthcare closer to more residents. It is farther from urban residents. Amherstburg, which is the farthest away today, is even farther away from the County Rd 42 location. Where the median distance today is 7.4 km, the median distance to the proposed location is 10.7 km.

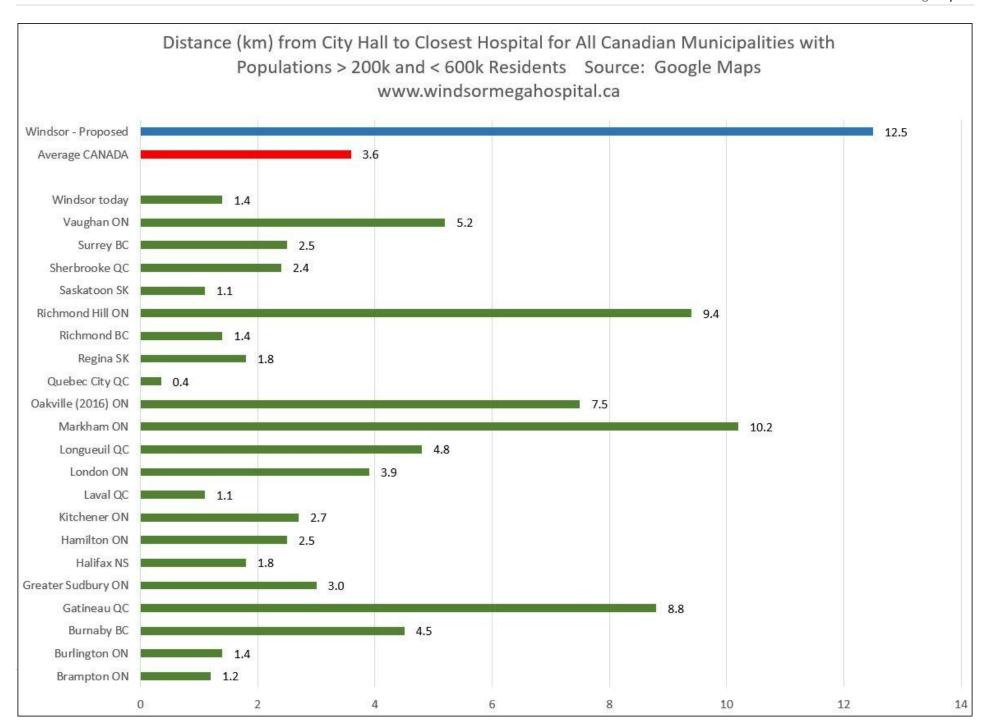
#### Windsor's lowest income neighbourhoods face the greatest increases in travel distance to the proposed site on County Rd 42.

Many residents' medical needs will not be addressed by the Urgent Care Clinic. It will not provide surgeries, clinics or access to surgical specialists, and it will not be open 24/7. Furthermore, Wards 2 and 5 are approximately 5 km from the Urgent Care Clinic location. There is more poverty and relatively lower car ownership in these two wards, making this a **social justice concern** that is not addressed by the proposed plans.



The proposed location is farther from Windsor's core than any **other hospital in Ontario**:



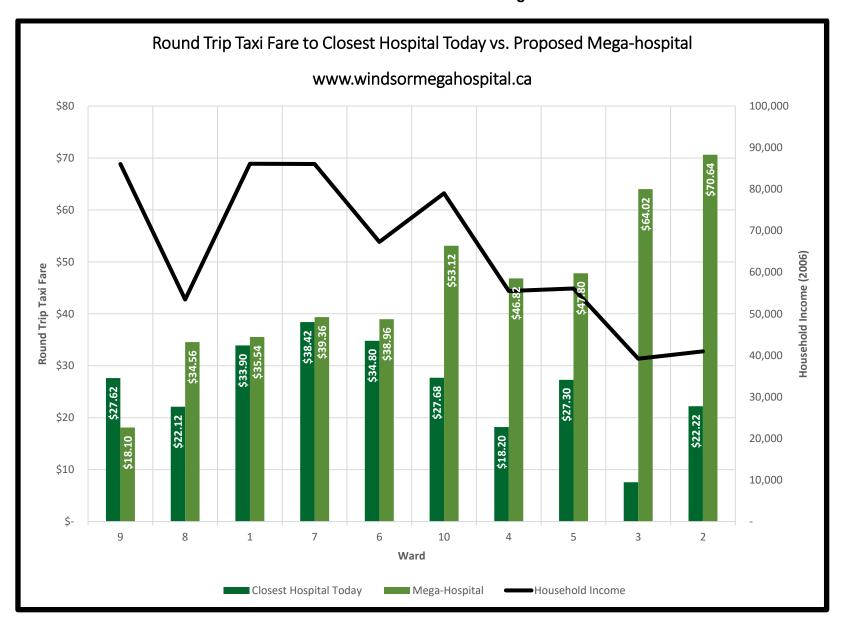


|                                     | 2011<br>Census<br>population | Location in centre of ward   | Met<br>Campus | Ouellette<br>Campus | shortest<br>distance | Mega<br>hospital | Round trip<br>today | Round trip to<br>Megahospital | Difference<br>in km | Change in km |
|-------------------------------------|------------------------------|------------------------------|---------------|---------------------|----------------------|------------------|---------------------|-------------------------------|---------------------|--------------|
| <u>Windsor Metro</u><br><u>Area</u> |                              |                              |               |                     |                      |                  |                     |                               |                     |              |
| Tecumseh                            | 23,610                       | Tecumseh/Manning             | 13.0          | 17.6                | 13.0                 | 8.4              | 613,860             | 396,648                       | - 4.6               | -35%         |
| LaSalle                             | 28,643                       | LaSalle (Reaume & Matchette) | 15.5          | 10.9                | 10.9                 | 14.4             | 624,417             | 824,918                       | 3.5                 | 32%          |
| 1                                   | 22,071                       | Cabana & Dominion            | 9.0           | 7.4                 | 7.4                  | 7.8              | 326,651             | 344,308                       | 0.4                 | 5%           |
| 9                                   | 19,945                       | 42 & Concession 7            | 5.7           | 10.2                | 5.7                  | 2.8              | 227,373             | 111,692                       | - 2.9               | -51%         |
| 7                                   | 23,058                       | Firgro∨e & Venetian          | 8.5           | 17.1                | 8.5                  | 8.5              | 391,986             | 391,986                       | -                   | 0%           |
| Lakeshore                           | 34,546                       | Lakeshore Discovery          | 21.4          | 25.9                | 21.4                 | 12.4             | 1,478,569           | 856,741                       | - 9.0               | -42%         |
| 10                                  | 19,698                       | Dominion & Northwood         | 7.5           | 5.4                 | 5.4                  | 9.6              | 212,738             | 378,202                       | 4.2                 | 78%          |
| Amherstburg                         | 21,556                       | Amherstburg centre           | 31.9          | 30.6                | 30.6                 | 33.1             | 1,319,227           | 1,427,007                     | 2.5                 | 8%           |
| 6                                   | 23,305                       | Isabelle & Edgar             | 7.5           | 8.8                 | 7.5                  | 8.6              | 349,575             | 400,846                       | 1.1                 | 15%          |
| 5                                   | 18,407                       | Central & Seminole           | 2.6           | 4.6                 | 2.6                  | 11.2             | 95,716              | 412,317                       | 8.6                 | 331%         |
| 4                                   | 24,126                       | Ontario & Lincoln            | 2.1           | 2.1                 | 2.1                  | 10.7             | 101,329             | 516,296                       | 8.6                 | 410%         |
| 8                                   | 18,780                       | Jefferson & Tecumseh         | 4.0           | 7.8                 | 4.0                  | 7.4              | 150,240             | 277,944                       | 3.4                 | 85%          |
| 2                                   | 20,042                       | College & Huron Church       | 6.9           | 4.3                 | 4.3                  | 18.0             | 172,361             | 721,512                       | 13.7                | 319%         |
| 3                                   | 21,432                       | Erie & Ouellette             | 4.0           | 0.4                 | 0.4                  | 16.0             | 17,146              | 685,824                       | 15.6                | 3900%        |
| Population                          | 319,219                      |                              |               |                     |                      | Aggrego          | ite increase        |                               |                     | 27%          |

#### **CAMPP's Analysis shows:**

- 1) 29% of W-E lives closer to the proposed location than to current hospitals.
- 2) **9% of Windsor** residents live closer to the proposed location.
- 3) Windsor residents live, on average, 4.85km from closest hospital today. The farthest a Windsor resident has to travel to hospital today is 8.5km. Half are closer than 5km, and almost 70% are closer than 6km.
- 4) For Windsor residents, the average distance will more than double, to 10.1km (18km for Ward 2).
- 5) County-wide, the aggregate distance increases from 10.9km to 13.1km.
- 6) 40% of Windsor residents (Wards 2-5, all of whom enjoy hospital facilities on their doorsteps today) will travel further than 10km.
- 7) County beneficiaries of the proposed hospital location are the more affluent Tecumseh and Lakeshore. Windsor wards that are disadvantaged the most include our lowest income residents. An urgent care facility and improved access to mental health services will not fully mitigate their loss of access to healthcare.

#### Windsor's lowest income wards face the highest taxi fares:



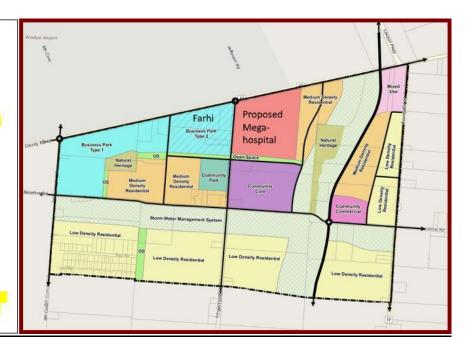
#### What Windsor's Official Plan says about the Location of the Proposed Site

#### 1.23 Agricultural Transition Areas

(added by OPA #60 - 05/07/07- B/L85-2007)

The Agricultural Transition Areas identified on Schedule A: Planning Districts & Policy Areas in the Primary Plan is comprised of a large portion of the lands acquired by the City of Windsor in 2002 as part of a Boundary Adjustment Agreement with the County of Essex and Town of Tecumseh. The Agricultural Transition Areas are generally located south of County Road 42, north of Highway 401 and to the eastern boundary of the City of Windsor. This entire area is intended to accommodate development over the twenty year planning horizon to 2026. However, development in this area will be subject to the completion of Secondary Plans and the availability of municipal servicing and infrastructure. Due to logical phasing for municipal servicing, some portions of the Agricultural Transition Area are not expected to develop for anywhere from five to twenty years.

At the time the Agricultural Transition Areas were added to the City of Windsor urban boundary, most were used for agricultural purposes, primarily crop production or small-scale livestock operations. It is important that these agricultural uses be able to continue and provide economic benefit to the residents and surrounding community until such time as development is needed and appropriate on the basis of population growth and servicing availability.



The Urgent Care Centre will have no overnight beds, no ambulance arrivals and no treatment for life-threatening conditions.

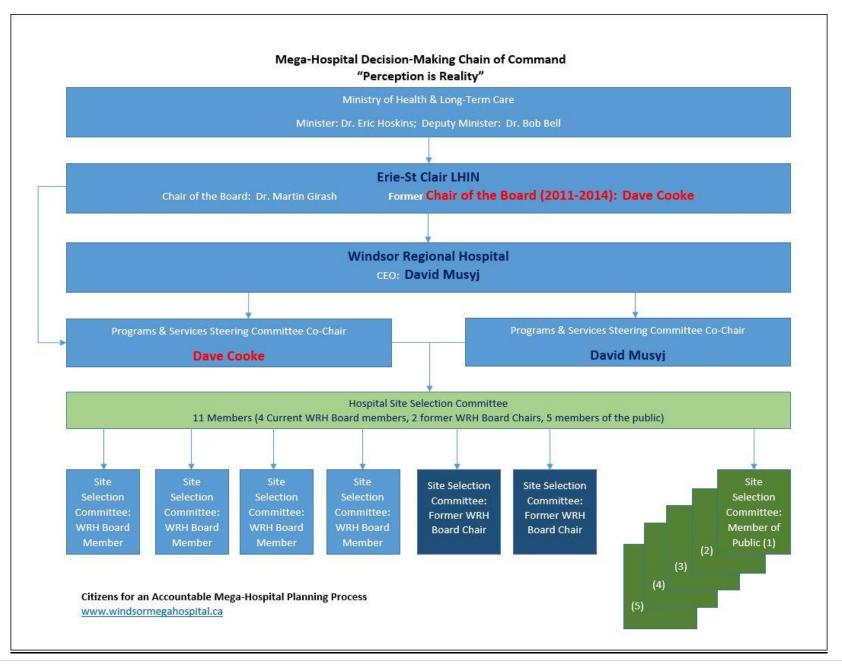
Ambulatory care clinics and operative care, MRI services, as well as the region's only emergency department will be located at the acute care hospital.

Patients with referrals to specialists and clinics will need to travel to the acute care hospital, according to the plan details that have been announced to the public and published in the Stage 1a and b planning documents.

There is no analysis of the extent of further referrals for patients visiting the emergency department who do not need to be admitted.

| CTAS 1 and 2 ER Visits<br>as a % of Total ER Visits at Ouellette Campus<br>2010-2013<br>www.windsormegahospital.ca |                                    |                |             |             |    |  |
|--|------------------------------------|----------------|-------------|-------------|----|--|
|  | UCC will be equ                    | iipped to tre  | at CTAS 3-5 | 5           |    |  |
| Treatment o  | f CTAS 1 and 2 p                   | atients will l | be at Acute | Care Hospit | al |  |
|  |                                    |                |             |             |    |  |
|  |                                    | 2010/11        | 2011/12     | 2012/13     |    |  |
|  | Total ER Visits                    | 56,602         | 57,868      | 60,368      |    |  |
|  |                                    |                |             |             |    |  |
| CTAS1  | Resuscitation                      | 342            | 368         | 386         |    |  |
| CTAS2  | Emergent                           | 18,292         | 18,727      | 19,376      |    |  |
|  |                                    | 18,634         | 19,095      | 19,762      |    |  |
|  |                                    |                |             |             |    |  |
| % of Tota  | al ER Visits                       | 33%            | 33%         | 33%         |    |  |
| Year on y  | Year on year caseload growth 2% 3% |                |             |             |    |  |

| Treatment for life-threatening conditions | Major surgery        | Stroke and heart attack intervention | Trauma                            |
|---|----------------------|--------------------------------------|-----------------------------------|
| Specialist<br>Referrals                   | Birthing<br>services | Minor (day)<br>surgery               | Ambulatory care clinics           |
| MRI                                       | Cancer<br>treatment  | Pre- and post-<br>op<br>appointments | Overnight stays                   |
| Ambulances                                | Palliative care      | Mental health beds                   | Speedy<br>transfers to<br>Detroit |



#### **Program and Services Steering Committee**

Below is a list of the 18 members of the **Program and Services Steering Committee**.

- Five of the members are connected with the LHIN. Gary Switzer is no longer with the LHIN and Ralph Ganter is now its CEO.
- Eight represent our hospitals.
- Two represent the CCAC.
- Two represent municipalities.
- One is the past President of the Essex County Medical Association.

#### Program and Services Steering Committee Members:

Dave Cooke - Co-Chair, Program and Services Steering Committee

David Musyj - Co-Chair, Program and Services Steering Committee; President & CEO, Windsor Regional Hospital

Carol Derbyshire - Executive Director, The Hospice of Windsor and Essex County and Chair, Hotel-Dieu Grace Healthcare (now Past Chair)

Steve Erwin - Manager, Corporate Communications & Government Relations, Windsor Regional Hospital

Ralph Ganter - Senior Director, Health System Design & Implementation, Erie St. Clair LHIN

Brian Gregg - CAO, County of Essex

Thom Hunt - City Planner/Executive Director, City of Windsor

Allison Johnson - Manager, Communications, Windsor Regional Hospital

Janice Kaffer- President and CEO, Hotel Dieu Grace Healthcare

Sandra Lariviere - Health System Design Manager, Erie St. Clair LHIN

Kevin Marshall - Director Facilities & Capital Planning, Windsor Regional Hospital

Lori Marshall - CEO, Erie St. Clair CCAC

Dr. Tim O'Callahan - President, Essex County Medical Association (now Past President)

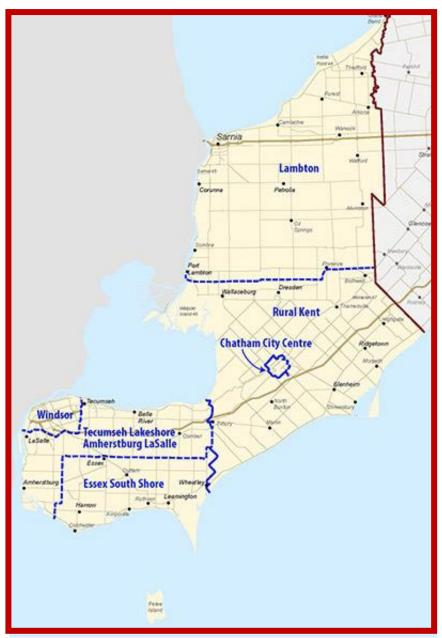
Terry Shields - President and CEO, Learnington District Memorial Hospital

MaryAnn Stirling - Erie St. Clair LHIN

Gary Switzer - CEO, Erie St. Clair LHIN

Gay Wyre - Chair, Windsor Regional Hospital (now Past Chair)

Annette Zimmer - Erie St. Clair CCAC



#### About the Erie St. Clair LHIN

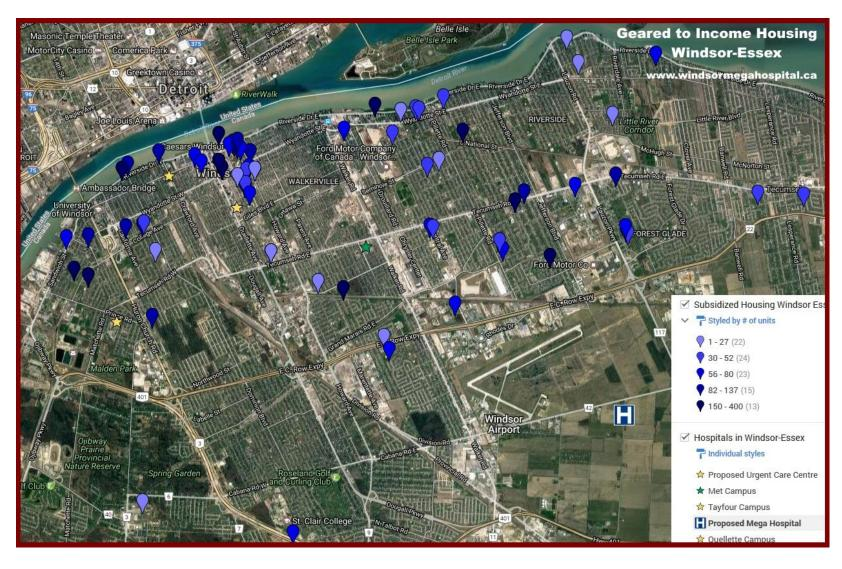
The Erie St. Clair LHIN has 6 sub-regions, and a total population of 636k residents. Windsor has one-third the population (218k) of the total region.

- 1) The LHIN's monthly Board meetings are usually held in Chatham, the geographic centre of the region.
- 2) <u>Windsor has no representation on the LHIN's Board:</u> None of the organization's 9 Board members live in Windsor.
- 3) Six of its Board members live in the areas inhabited by just a third of the population
- 4) Under the Windsor-Essex Hospitals Systems Plan, two subregions (Windsor and Tecumseh-Lakeshore-Amherstburg-LaSalle) will share one hospital between them.



The map below zooms in on subsidized housing within the Windsor CMA. The greatest concentration is in Windsor's downtown area, as well as to the east of downtown.

Almost all housing is well north of E.C. Row Expressway.



#### Transit Usage Map: Last Updated in 2001

Taken from City of Windsor Transportation Master Plan

**Transit usage is strongly inversely correlated with income**. In Wards 2 and 3 (marked A and B respectively) more than 10% of the population is wholly dependent on public transit for its transportation needs. These areas also correlate with the concentration of poverty as mapped on the previous two pages.

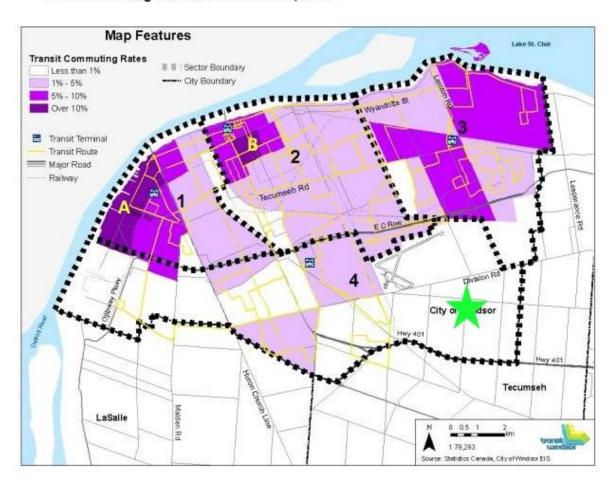


Exhibit 2-10: Regular Transit Commuters, 2001

This map is taken from the Erie-St. Clair LHIN IHSP4 report.

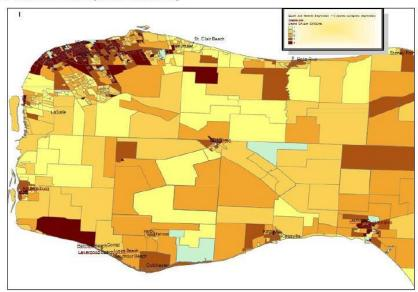
It shows areas in Essex County where people live in poverty and are more likely to have higher hospitalization rates.

While the scale of the map makes it hard to see the detail, it shows a **correlation with transit usage** in the previous map.

The proposed location of the new hospital is far from the areas of greatest social deprivation:

#### **Social Deprivation**

Figure 5: Windsor/Essex Deprivation Index Map



SDI mapping for Windsor/Essex indicated the following:

Key areas with a high concentration of social deprivation that require attention include Windsor West, Windsor City Centre and Essex County South Shore. These areas have:

- · very high percentages of people living below the low-income cut-off
- very high unemployment rates
- higher utilization for hospital separation rate, average total acute and ALC LOS in comparison to Ontario
- higher CHF and ischemic heart disease hospital discharges per population than Ontario
- · a high active mental health case rate

#### **Vacant Windsor Project**

While the majority of these vacant lots wouldn't be suitable for a hospital, they point to the extent of the hollowing out of Windsor's core.



# Questions Relating to the Hospital Proposal Presented to the Board of the Erie St. Clair LHIN on May 24, 2016

#### **ACCESS**

- 1. Why are no satellite facilities proposed for county municipalities, e.g. Urgent Care facilities with diagnostic services in Essex and Amherstburg?
- 2. What lessons have been learned regarding moving hospitals far from their patient populations? For example, Brampton recently built its hospital 9 km from the city centre and is currently building a new day facility downtown with services that include surgery and ambulatory care.
- 3. What analysis exists to assess the transportation and other barriers of patients (60%) whose healthcare needs won't be met at the Urgent Care facility?
- 4. What strategies have been developed to eliminate patient confusion in determining which facility is appropriate for their medical needs?
- 5. What percentage of ER patients who are not admitted to hospital receive referrals for follow-up specialist or other care?
- 6. What transportation barriers exist to access this care?

#### COST

- 7. Why were alterations made to the Consulting Engineer's calculations for the two shortlisted sites without prior consultation with him?
- 8. What financial impact analysis exists relating to EMS transfers between the proposed Urgent Care Facility to the proposed Megahospital on County Road 42? What capital outlays and additional EMS personnel will be needed and who will bear this cost?
- 9. Why was transit to the hospital site not included in site cost comparisons?

#### **URBAN PLANNING**

- 10. Have physicians with offices near the two existing hospitals been surveyed to determine whether they intend to move if the new hospital is built on County Road 42? If yes, what were the results?
- 11. What analysis has been performed to determine the impact on the neighbourhoods surrounding the existing hospitals following demolition?
- **12.**To what extent were population densities of the municipalities and neighbourhoods considered when assessing the suitability of the proposed location?

#### **TRANSPARENCY**

- 13. Gary Switzer told CAMPP in a meeting on December 3, 2015, that the LHIN had data on public consultations that had taken place on the location of the mega-hospital. He said he would get it to us after returning to his office. We never received this information and request again that it be made public.
- 14. What opportunities did the public have to provide feedback **in ways that were formally measured** regarding the location of the new hospital and its satellite facilities?
- 15. If such data doesn't exist, as we believe, what will the LHIN do to facilitate an objective public consultation?
- 16. What was the process to determine whether infrastructure costs should be included or excluded from site cost considerations?

#### **ENVIRONMENT**

- 17. How does the greenfield hospital location relate to Federal, Provincial and Municipal environmental legislation and policy, for example Ontario's Climate Change Strategy?
- 18. How was it possible to overlook the Wynne Government's goal to protect productive farmland from development, especially in view of the region's low population growth expectations and the abundance of brownfield and infill land in Windsor?
- 19. What other creative site development options were explored that could avoid the need for a large expanse of surface parking, e.g. a smaller site with a privately owned and financed parking structure on an adjoining site?
- 20. Please explain why you think the County 42 road site is a superior choice to site "V", which was rated higher by the Site Selection Committee.